

5 m 10 m 20 m



- THIS DRAWING IS THE SUBJECT OF COPYRIGHT WHICH VESTS IN SADLER BROWN LIMITED. IT IS AN INFRINGEMENT OF COPYRIGHT TO REPRODUCE THIS DRAWING, BY WHATEVER MEANS, INCLUDING ELECTRONIC, WITHOUT THE EXPRESS WRITTEN CONSENT OF SADLER BROWN LIMITED WHICH RESERVES ALL ITS RIGHTS.
- SADLER BROWN LIMITED ASSERTS ITS RIGHTS TO BE IDENTIFIED AS THE AUTHOR OF THIS DESIGN.
- DRAWING NOT TO BE SCALED.
- REPORT ERRORS & OMISSIONS TO ARCHITECT.
 CHECK ALL DIMENSIONS ON SITE.
- DRAWING TO BE READ IN CONJUNCTION WITH THE HEALTH AND SAFETY PLAN AND ALL RELEVANT RISK ASSESSMENTS.

N.B. Indicative Landscaping
Proposals provided by others.
For detailed landscaping and vehicle access proposals refer to drawings by Landscape Architect.

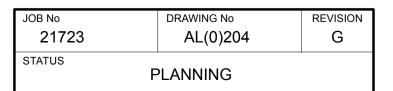
D	27/02/2018	JD	Draft Issue to Design Team	KB
С	23/02/2018	JD	Window locations revised.	КВ
В	02/02/2018	JD	Revised to client comments.	KB
Α	16/01/2017	JD	Revised to client comments. Issued for comment.	КВ
REV.	DATE	DRN	DESCRIPTION	CHKD
PRO	JECT			
CLIE		1168	ter Bridge	
N	1r J. Red	diho	ugh	
DRA	WING			
Ρ	roposed	Firs	t Floor Plan	

G 21/05/2018 JD Revised to client comments for planning. KB

F 05/04/2018 JD Planning issue. E 09/03/2018 JD Client issue.

SADLER BROWN **ARCHITECTURE**

SCALE SHEET SIZE DRAWN CHECKED DATE 1:100 @ A1 JD KB 08/09/17



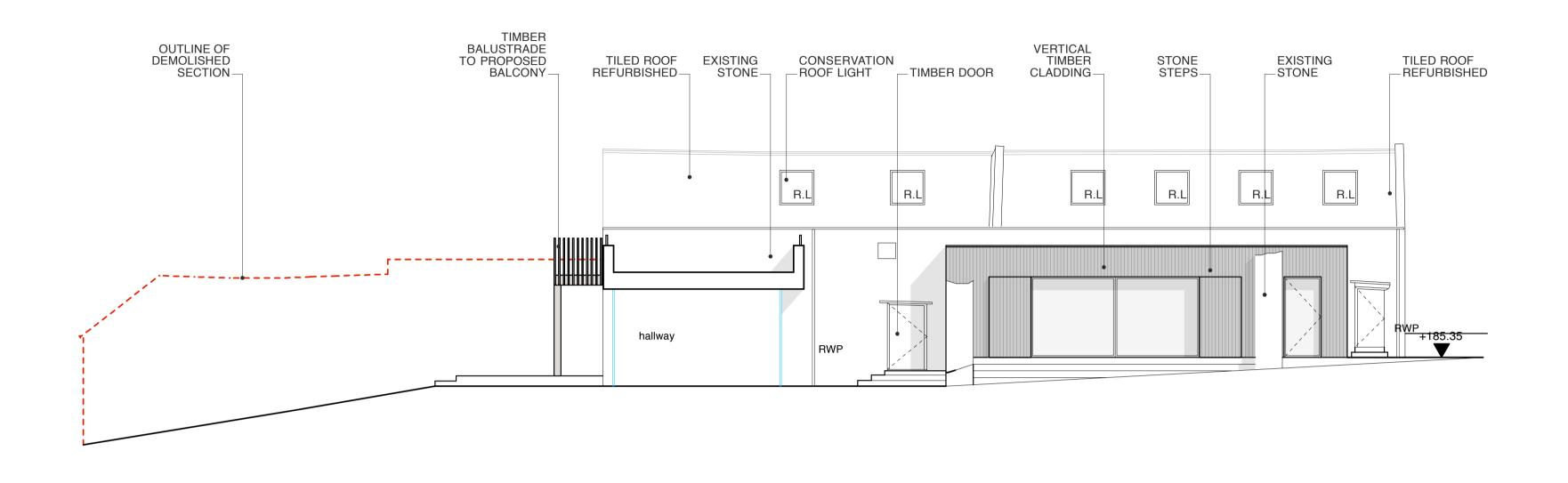
- © SADLER BROWN LIMITED

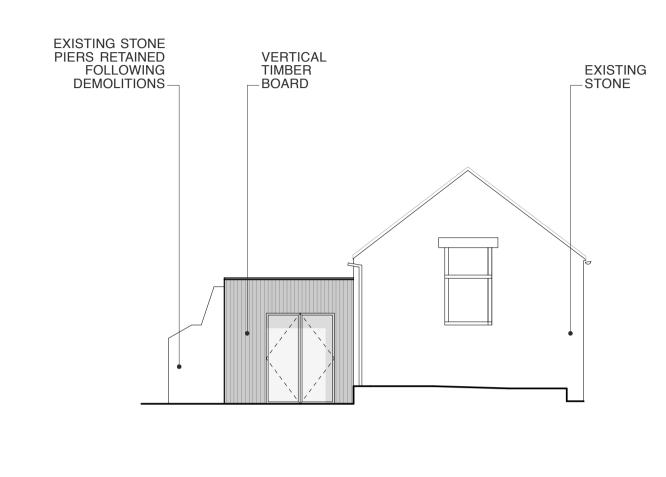
 THIS DRAWING IS THE SUBJECT OF COPYRIGHT WHICH VESTS IN SADLER BROWN LIMITED. IT IS AN INFRINGEMENT OF COPYRIGHT TO REPRODUCE THIS DRAWING, BY WHATEVER MEANS, INCLUDING ELECTRONIC, WITHOUT THE EXPRESS WRITTEN CONSENT OF SADLER BROWN LIMITED WHICH RESERVES ALL ITS RIGHTS.

 SADLER BROWN LIMITED ASSERTS ITS RIGHTS TO BE IDENTIFIED AS THE AUTHOR OF THIS DESIGN.
 - DRAWING NOT TO BE SCALED.
 REPORT ERRORS & OMISSIONS TO ARCHITECT.
 CHECK ALL DIMENSIONS ON SITE.
- CHECK ALL DIMENSIONS ON SITE.
 DRAWING TO BE READ IN CONJUNCTION WITH THE HEALTH AND SAFETY PLAN AND ALL RELEVANT RISK ASSESSMENTS.

N.B. PRPOPOSED LANDSCAPING INDICATIVE.

For landscaping proposals refer to drawings by Landscape Architect





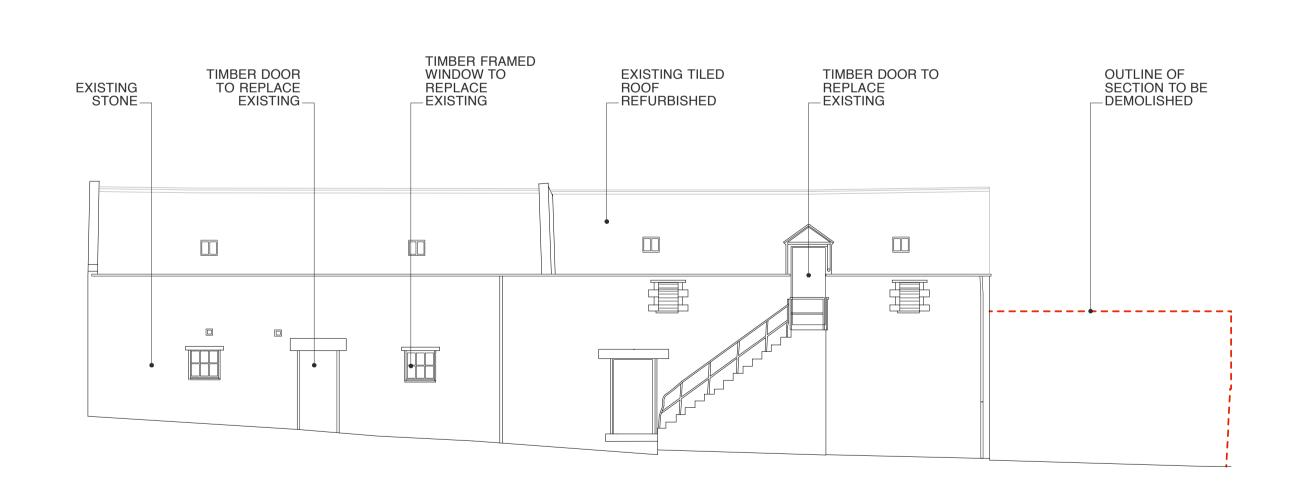
South West Elevation

Elevation E Proposed North West Elevation

DATUM 180.00

Elevation F Proposed South West Elevation

DATUM 180.00



Elevation G Proposed South East Elevation DATUM 180.00

+191.655
+188.680

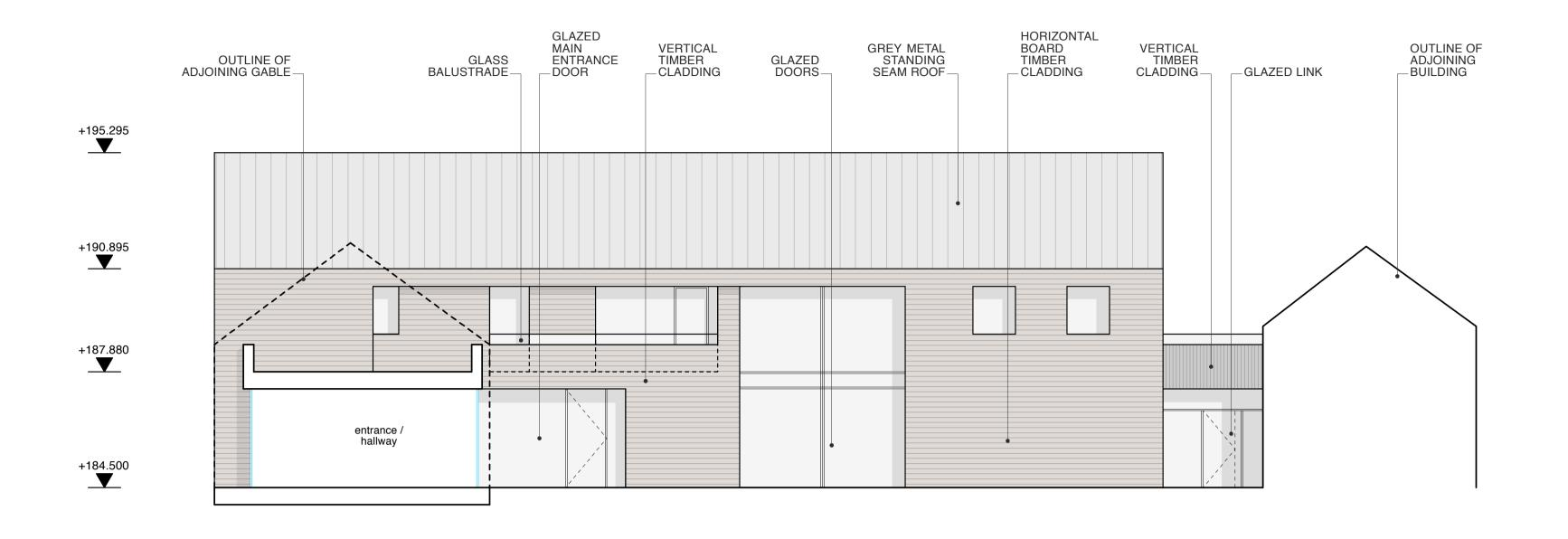
HORIZONTAL BOARD TIMBER CLADDING —

Elevation H DATUM 180.00
Proposed Garage
Side Elevation

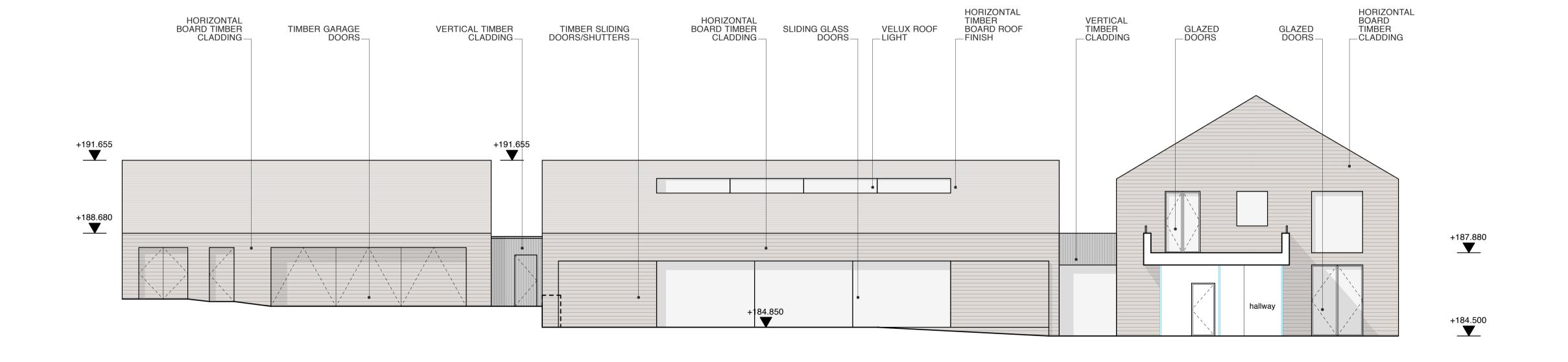
Α	11/06/20	18 JD I	Revised For Planni	ng issue.	KB
-	05/04/20	1 1	Planning Issue.		KB
REV	. DATE	DRN	DESCRIPTION		CHKE
PRO	DJECT				
			se at Town-C)-Rule,	
n	ear Bo	nchest	er Bridge		
CLII					
	ENT				
		eddihou	ugh		
		eddihou	ugh		
		eddihou	ugh		
N		eddihou	ugh		
N	Mr J. Re			G & H	
N	Mr J. Re		ugh rations E, F, (G & H	
N	Mr J. Re			G & H	
N	Mr J. Re			G & H	
N	Mr J. Re			G & H	
DRA F	Mr J. Re		rations E, F, (G & H CHECKED KB	DATE

SADLER BROWN ARCHITECTURE
11 - 12 Riverside Studios Amethyst Road Newcastle upon Tyne NE4 7YL T: 0191 265 7080 E: info @ sadlerbrown. co. uk W: www. sadlerbrown. co. uk

JOB No	DRAWING No	REVISION
21723	AL(0)210	A
STATUS	PLANNING	'



DATUM 180.00 **Elevation A** Proposed South Elevation



Elevation B Proposed West Elevation DATUM 180.00

0 1M 2M 3M 4M 5M

© SADLER BROWN LIMITED

- THIS DRAWING IS THE SUBJECT OF COPYRIGHT WHICH VESTS IN SADLER BROWN LIMITED. IT IS AN INFRINGEMENT OF COPYRIGHT TO REPRODUCE THIS DRAWING, BY WHATEVER MEANS, INCLUDING ELECTRONIC, WITHOUT THE EXPRESS WRITTEN CONSENT OF
- SADLER BROWN LIMITED WHICH RESERVES ALL ITS RIGHTS. SADLER BROWN LIMITED ASSERTS ITS RIGHTS TO BE IDENTIFIED AS
- THE AUTHOR OF THIS DESIGN.
- DRAWING NOT TO BE SCALED.
- REPORT ERRORS & OMISSIONS TO ARCHITECT. CHECK ALL DIMENSIONS ON SITE.
- DRAWING TO BE READ IN CONJUNCTION WITH THE HEALTH AND SAFETY PLAN AND ALL RELEVANT RISK ASSESSMENTS.

N.B. PRPOPOSED LANDSCAPING

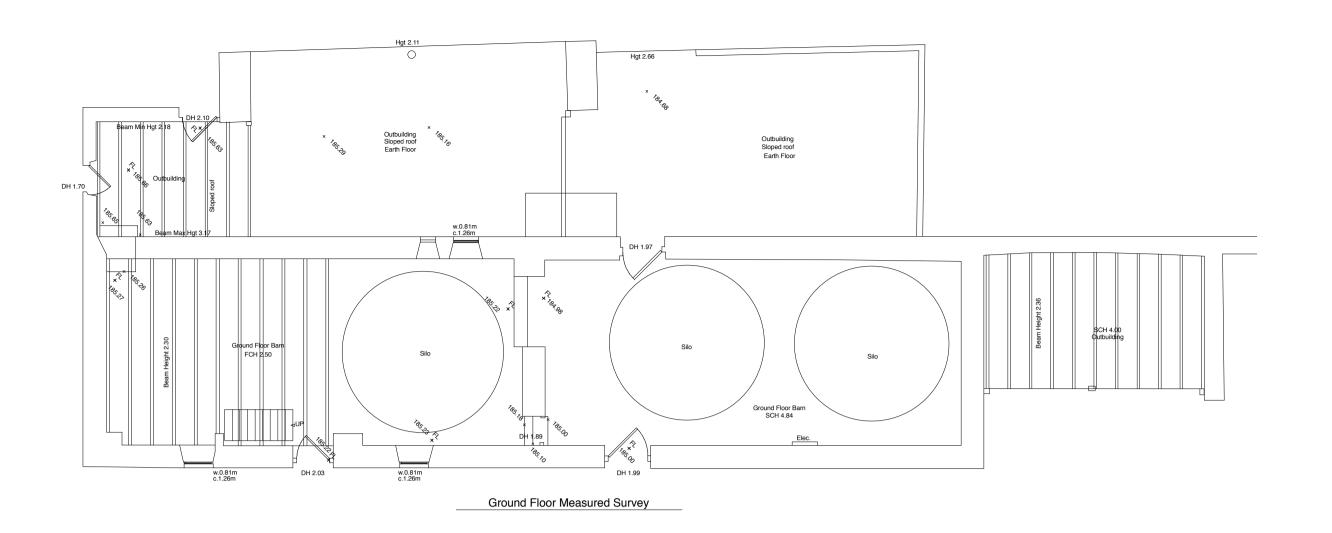
INDICATIVE.

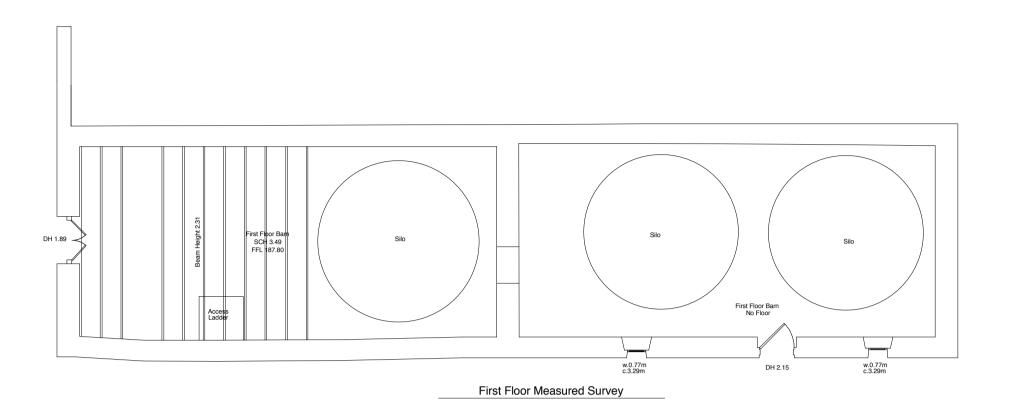
For landscaping proposals refer to drawings by Landscape Architect

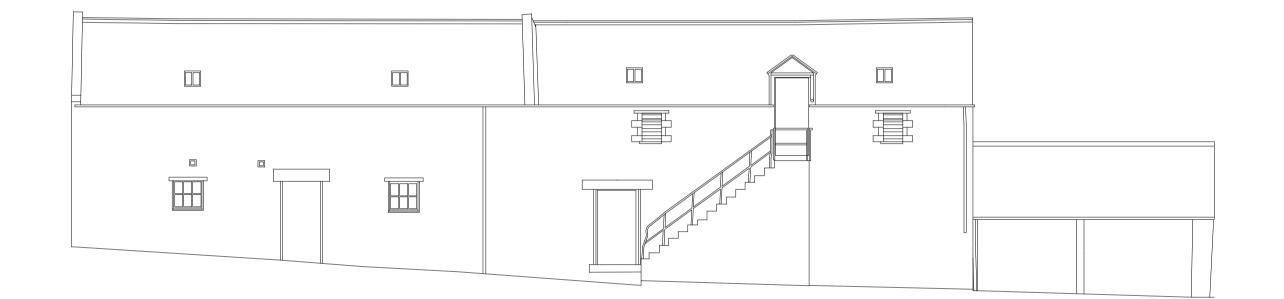
В	11/06/20	18 JD R	evised for Plannin	g Issue.	KB
Α	05/04/20		anning Issue.		KB
	DATE	1 1	ESCRIPTION		СН
	JECT				
	-		e at Town-C)-Rule,	
n	ear Bo	ncheste	r Bridge		
CLIE	ENT				
		eddihou	h		
		eddihou	gh		
		eddihou	gh		
		eddihou	gh		
N		eddihou	gh		
N DRA	Mr J. Re				
N.	Mr J. Re		gh tions A & B		
N.	Mr J. Re				
N.	Mr J. Re				
N DRA	Mr J. Re				
DR4	Mr J. Re		tions A & B	CHECKED	DATE

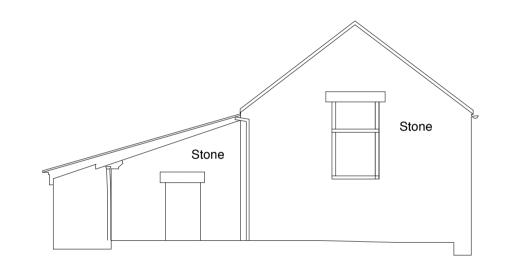
SADLER BROWN ARCHITECTURE

JOB No	DRAWING No	REVISION
21723	AL(0)207	В
STATUS		
	PLANNING	





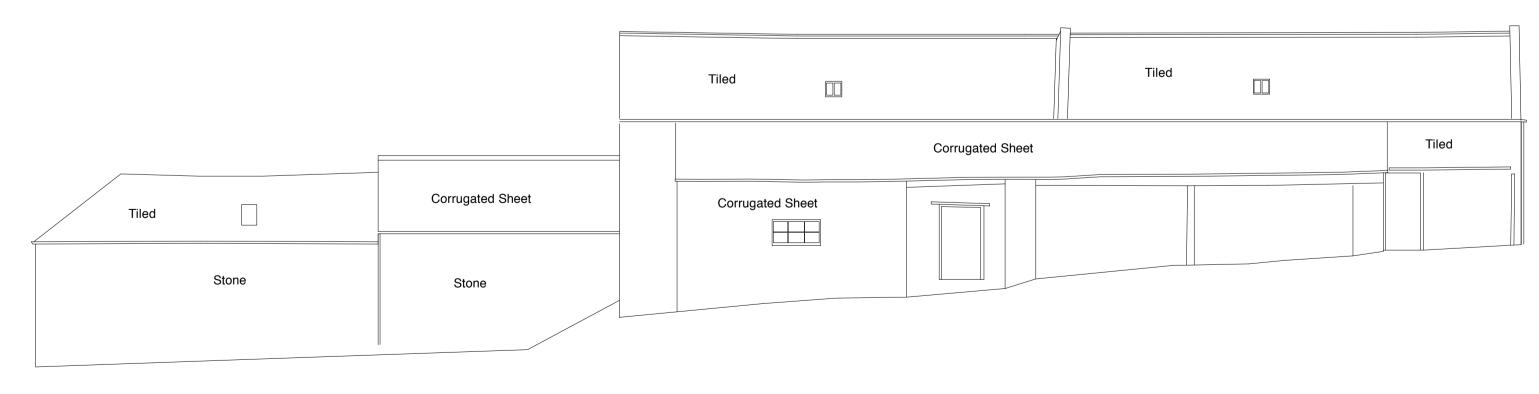


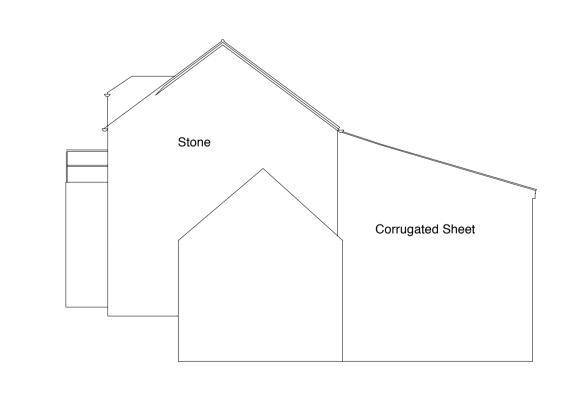


South East Elevation

South West Elevation

Datum 180.00m





North West Elevation

Datum 180.00m

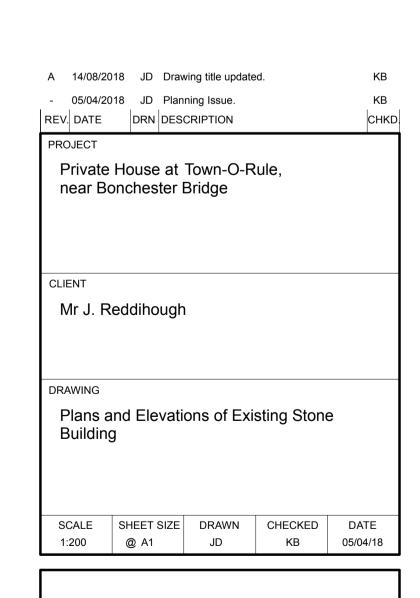
Datum 180.00m

5 m 10 m 20 m

© SADLER BROWN LIMITED

- THIS DRAWING IS THE SUBJECT OF COPYRIGHT WHICH VESTS IN SADLER BROWN LIMITED. IT IS AN INFRINGEMENT OF COPYRIGHT TO REPRODUCE THIS DRAWING, BY WHATEVER MEANS, INCLUDING ELECTRONIC, WITHOUT THE EXPRESS WRITTEN CONSENT OF SADLER BROWN LIMITED WHICH RESERVES ALL ITS RIGHTS.
- SADLER BROWN LIMITED ASSERTS ITS RIGHTS TO BE IDENTIFIED AS THE AUTHOR OF THIS DESIGN.
- DRAWING NOT TO BE SCALED.
- REPORT ERRORS & OMISSIONS TO ARCHITECT.
- CHECK ALL DIMENSIONS ON SITE.
 DRAWING TO BE READ IN CONJUNCTION WITH THE HEALTH AND SAFETY PLAN AND ALL RELEVANT RISK ASSESSMENTS.

N.B. Survey Info provided by others.

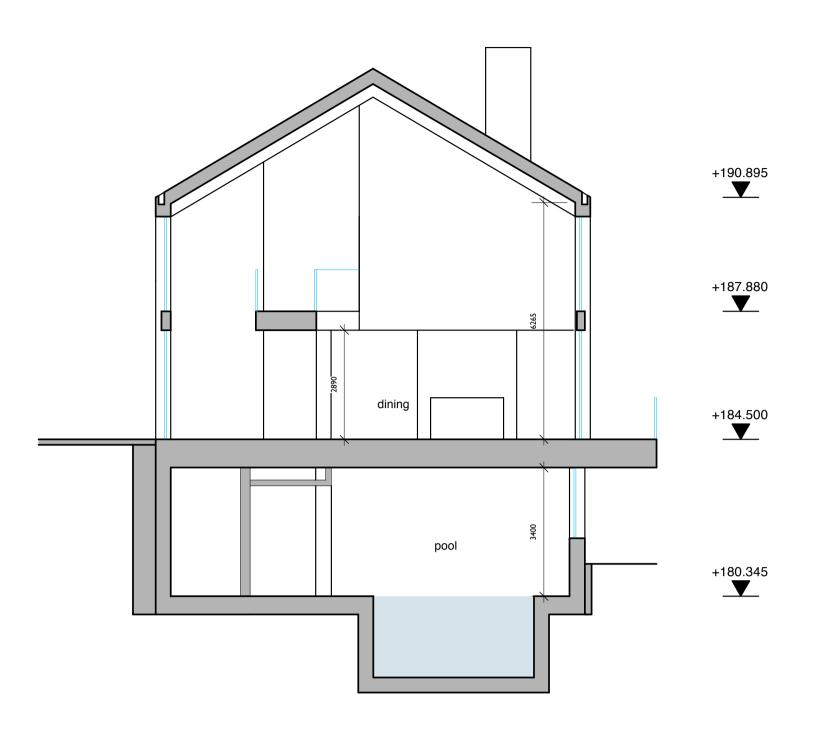


JOB No	DRAWING No	REVISION
21723	AL(0)102	Α

PLANNING

STATUS

SADLER BROWN ARCHITECTURE



Proposed Section A

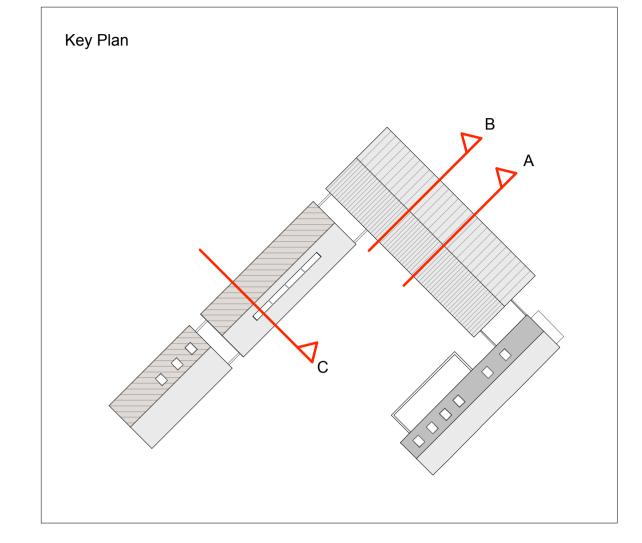
HOUSE SHORT SECTION

+190.895 master 58 bathroom 88 balcony +187.880 living hallway +184.500 pool +180.345

DATUM 175.00

Proposed Section B

HOUSE SHORT SECTION



© SADLER BROWN LIMITED

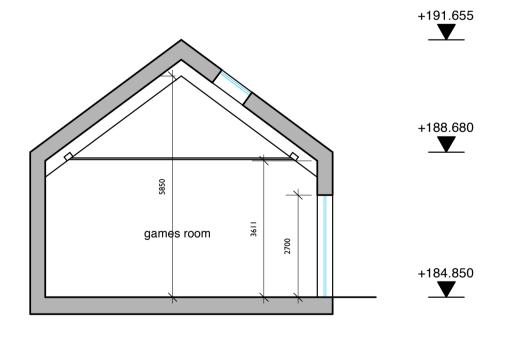
■ THIS DRAWING IS THE SUBJECT OF COPYRIGHT WHICH VESTS IN SADLER BROWN LIMITED. IT IS AN INFRINGEMENT OF COPYRIGHT TO REPRODUCE THIS DRAWING, BY WHATEVER MEANS, INCLUDING ELECTRONIC, WITHOUT THE EXPRESS WRITTEN CONSENT OF SADLER BROWN LIMITED WHICH RESERVES ALL ITS RIGHTS.

SADLER BROWN LIMITED ASSERTS ITS RIGHTS TO BE IDENTIFIED AS THE AUTHOR OF THIS DESIGN.

CHECK ALL DIMENSIONS ON SITE.

DRAWING TO BE READ IN CONJUNCTION WITH THE HEALTH AND SAFETY PLAN AND ALL RELEVANT RISK ASSESSMENTS.

■ DRAWING NOT TO BE SCALED.
■ REPORT ERRORS & OMISSIONS TO ARCHITECT.



DATUM 175.00

DATUM 180.00

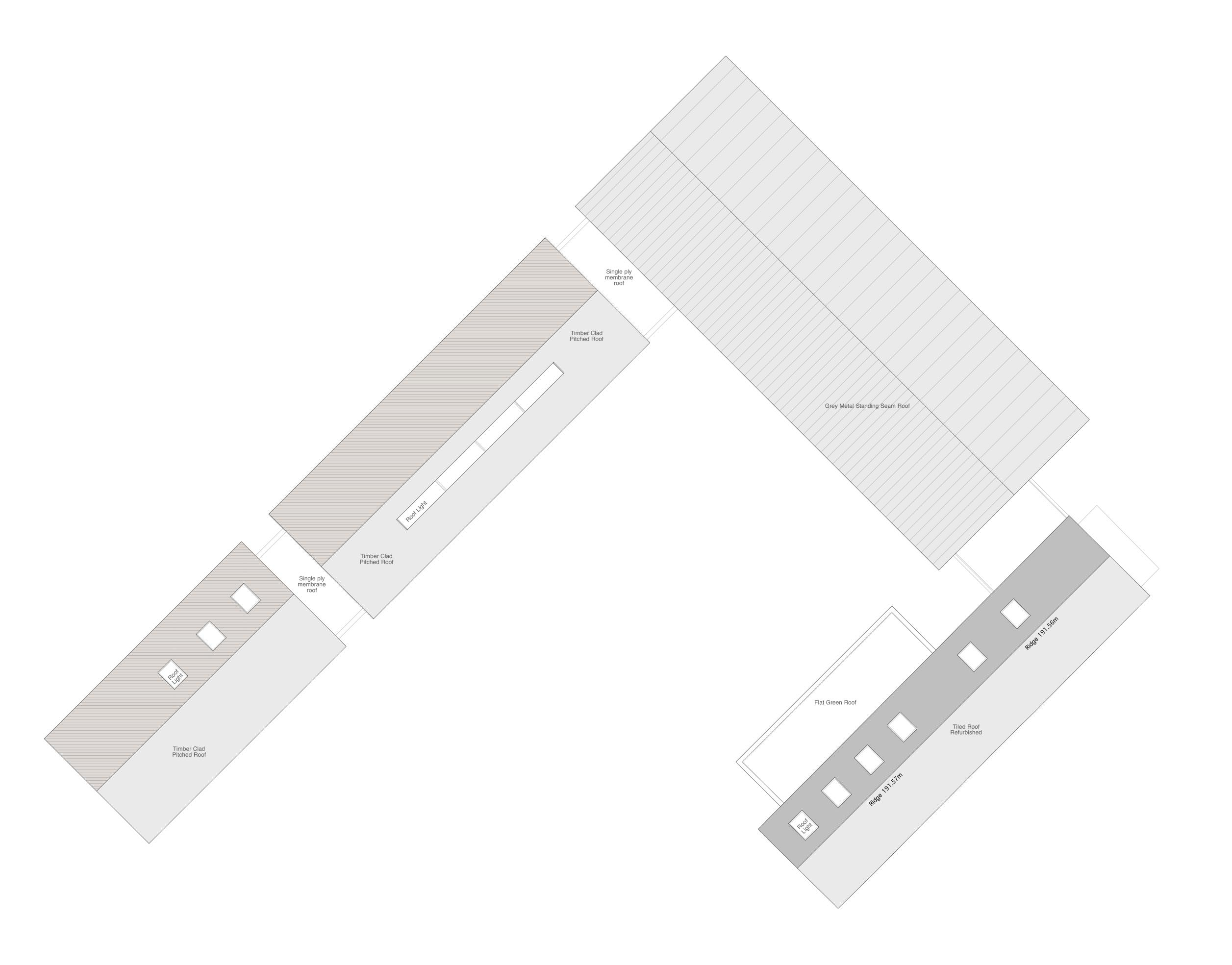
Proposed Section C GAMES ROOM SECTION

B 05/04/2 A 08/03/2		nning Issue. ght dims added.		KB KB
REV. DATE	DRN DES	CRIPTION		СНК
PROJECT				
	sed House onchester		-Rule,	
CLIENT				
M/r I E	Paddihauah			
Mr J. F	Reddihough	1		
Mr J. F	Reddihough	1		
DRAWING	Reddihough			
DRAWING				
DRAWING			CHECKED	DATE

	ethyst Road Newcastle upon Tyr sadlerbrown. co. uk W: www. sa	
JOB No	DRAWING No	REVISION

SADLER BROWN **ARCHITECTURE**

AL(0)209 21723 STATUS PLANNING



10 m 5 m 20 m

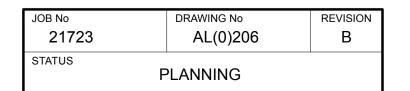


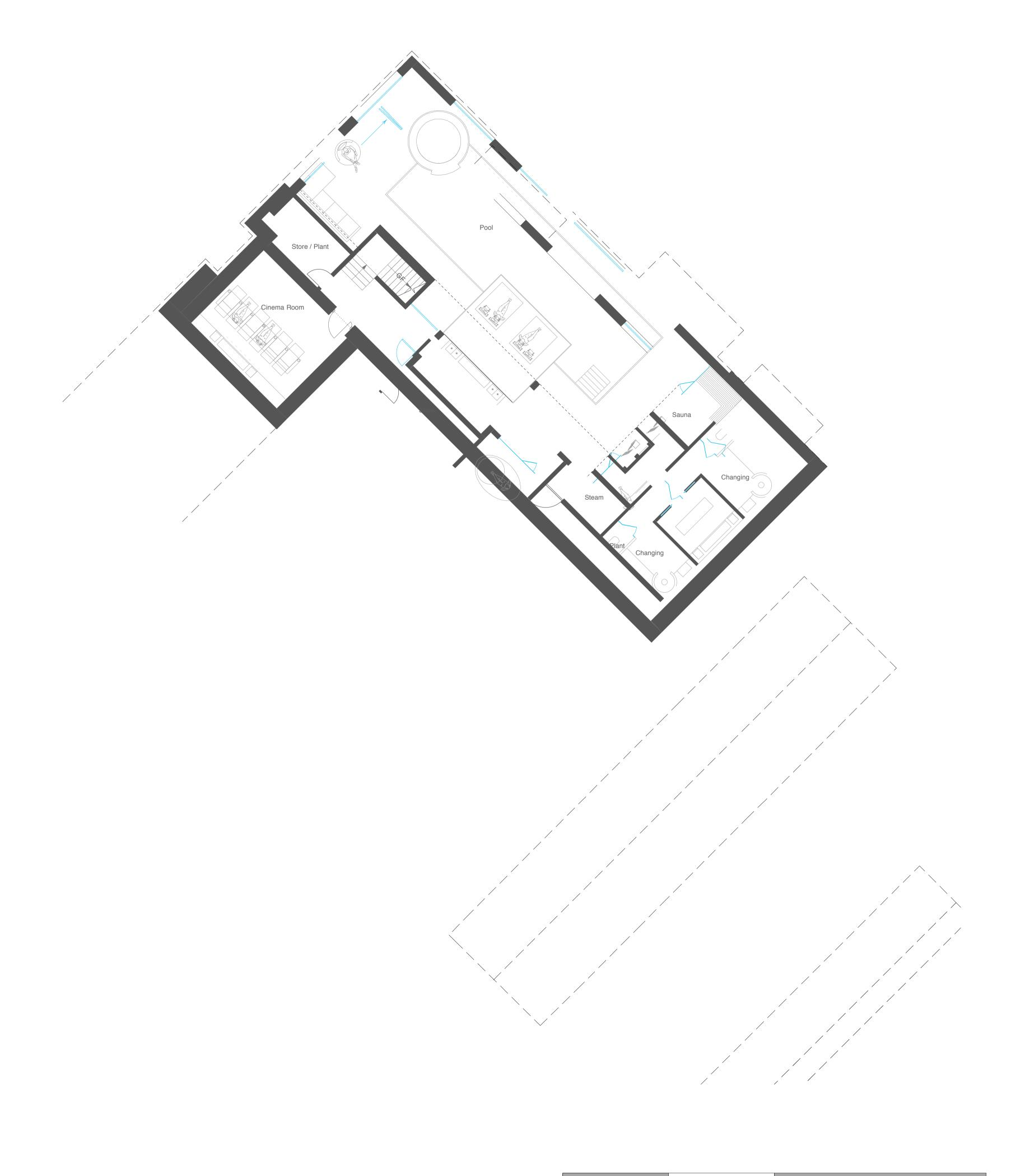
- THIS DRAWING IS THE SUBJECT OF COPYRIGHT WHICH VESTS IN SADLER BROWN LIMITED. IT IS AN INFRINGEMENT OF COPYRIGHT TO REPRODUCE THIS DRAWING, BY WHATEVER MEANS, INCLUDING ELECTRONIC, WITHOUT THE EXPRESS WRITTEN CONSENT OF SADLER BROWN LIMITED WHICH RESERVES ALL ITS RIGHTS.
- SADLER BROWN LIMITED ASSERTS ITS RIGHTS TO BE IDENTIFIED AS THE AUTHOR OF THIS DESIGN.
- DRAWING NOT TO BE SCALED.
- REPORT ERRORS & OMISSIONS TO ARCHITECT.
- CHECK ALL DIMENSIONS ON SITE.
- DRAWING TO BE READ IN CONJUNCTION WITH THE HEALTH AND SAFETY PLAN AND ALL RELEVANT RISK ASSESSMENTS.

N.B. Indicative Landscaping
Proposals provided by others.
For detailed landscaping and vehicle access proposals refer to drawings by Landscape Architect.

B 14/08/	2018 JD Dra	wing status upda	ated.	KB
A 05/04/	2018 JD Pla	nning issue.		KB
- 09/03/	2018 JD Clie	nt issue.		КВ
REV. DATE	DRN DES	CRIPTION		СНКЕ
PROJECT				
	e House at 3onchester		ule,	
CLIENT				
Mr J	Reddihoug	n		
5.				
DRAWING				
Propo	sed Roof F	lan		
SCALE	SHEET SIZE		CHECKED	DATE
1:100	@ A1	JD	KB	20/02/18

SADLER BROWN **ARCHITECTURE**





10 m



- THIS DRAWING IS THE SUBJECT OF COPYRIGHT WHICH VESTS IN SADLER BROWN LIMITED. IT IS AN INFRINGEMENT OF COPYRIGHT TO REPRODUCE THIS DRAWING, BY WHATEVER MEANS, INCLUDING ELECTRONIC, WITHOUT THE EXPRESS WRITTEN CONSENT OF SADLER BROWN LIMITED WHICH RESERVES ALL ITS RIGHTS.
- SADLER BROWN LIMITED ASSERTS ITS RIGHTS TO BE IDENTIFIED AS THE AUTHOR OF THIS DESIGN.
- DRAWING NOT TO BE SCALED.
 REPORT ERRORS & OMISSIONS TO ARCHITECT.
 CHECK ALL DIMENSIONS ON SITE.
- DRAWING TO BE READ IN CONJUNCTION WITH THE HEALTH AND SAFETY PLAN AND ALL RELEVANT RISK ASSESSMENTS.

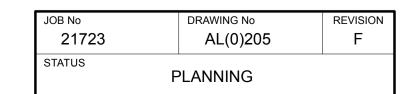
N.B. Indicative Landscaping
Proposals provided by others.
For detailed landscaping and vehicle access proposals refer to drawings by Landscape Architect.

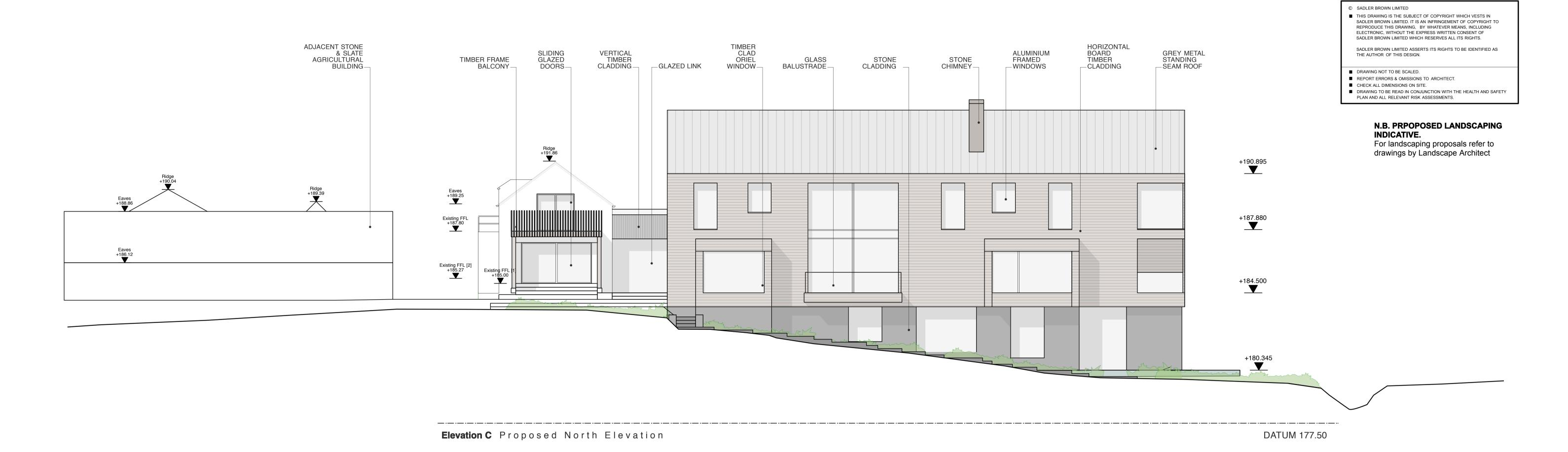
Е	05/04/2018	JD	Planning Issue.	KB
D	09/03/2018	JD	Client Issue.	KB
С	27/02/2018	JD	Draft Issue to Design Team	KB
В	23/02/2018	JD	Window locations revised.	KB
Α	02/02/2018	JD	Revised to client comments.	KB
-	16/01/2018	JD	Revised to client comments. Issued for comment.	KB
REV.	DATE	DRN	DESCRIPTION	СНКІ
DDC	JEOT			
PRO	JECT			

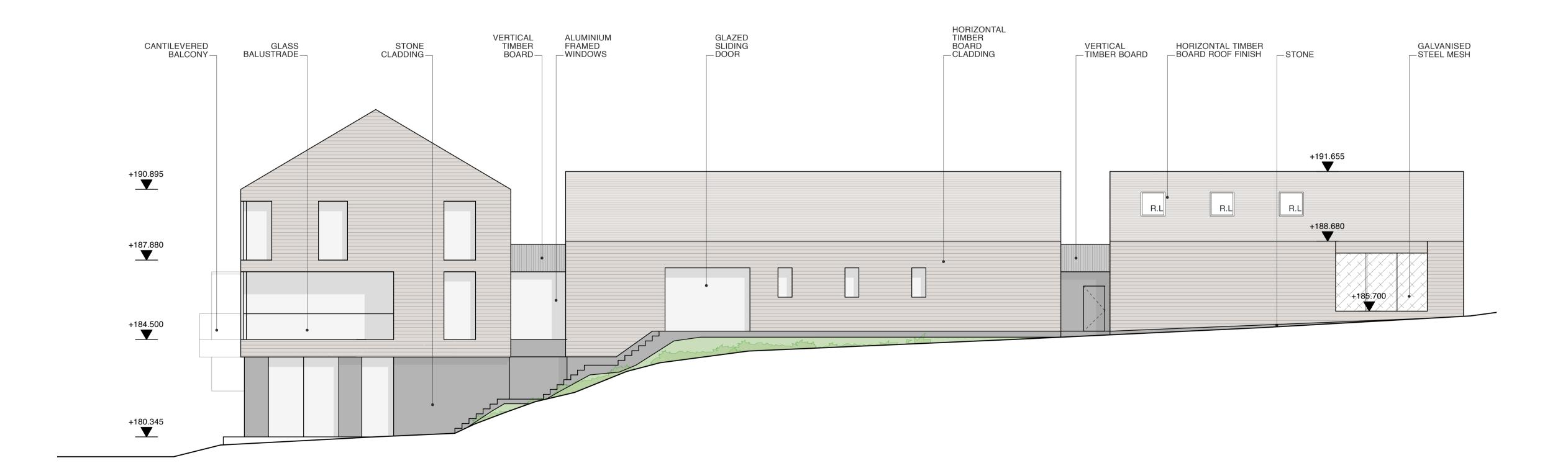
F 21/05/2018 JD Revised to client comments for planning. KB

near Bonchester Bridge				
CLIENT				
Mr J. Reddihough				
DRAWING				
Proposed Lower Ground Floor Plan				
SCALE 1:100	SHEET SIZE	DRAWN	CHECKED KB	DATE 16/01/18
1.100	@ A1	JD	NB	10/01/18

SADLER BROWN **ARCHITECTURE**







Elevation D Proposed West Elevation DATUM 175.00

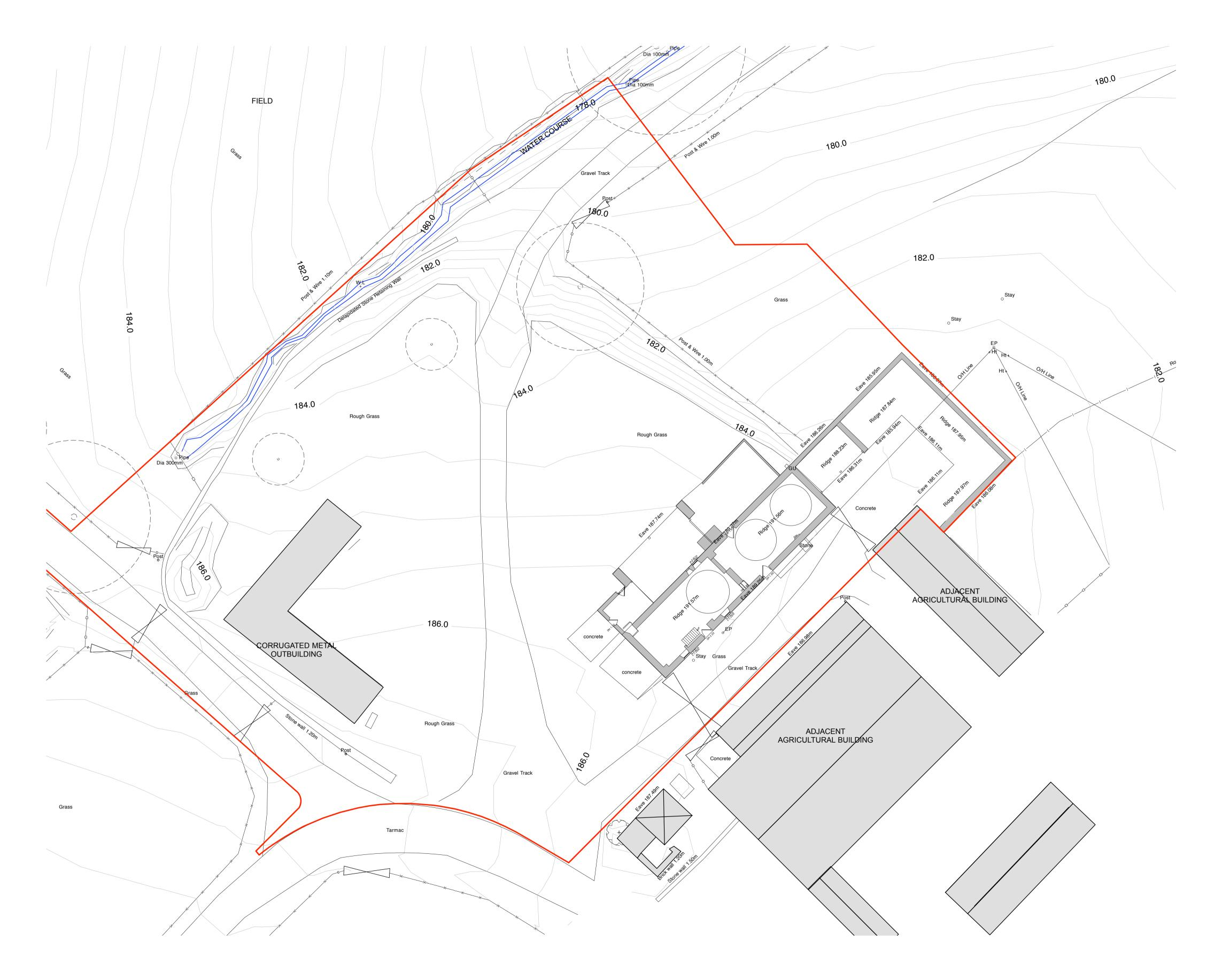
B 11/06/2018 JD Revised for Planning Issue. KB
A 05/04/2018 JD Planning Issue. KB
REV DATE DRN DESCRIPTION CHKD
PROJECT
Proposed House at Town-O-Rule,
near Bonchester Bridge

CLIENT
Mr J. Reddihough

DRAWING
Proposed Elevations C & D

SCALE SHEET SIZE DRAWN CHECKED DATE
1:100 A A1 JD KB 22/02/18

JOB NO	DRAWING NO	REVISION	
21723	AL(0)208	В	
STATUS PLANNING			



5 m

- © SADLER BROWN LIMITED
- THIS DRAWING IS THE SUBJECT OF COPYRIGHT WHICH VESTS IN SADLER BROWN LIMITED. IT IS AN INFRINGEMENT OF COPYRIGHT TO REPRODUCE THIS DRAWING, BY WHATEVER MEANS, INCLUDING ELECTRONIC, WITHOUT THE EXPRESS WRITTEN CONSENT OF SADLER BROWN LIMITED WHICH RESERVES ALL ITS RIGHTS.
- SADLER BROWN LIMITED ASSERTS ITS RIGHTS TO BE IDENTIFIED AS THE AUTHOR OF THIS DESIGN.
- DRAWING NOT TO BE SCALED.
 REPORT ERRORS & OMISSIONS TO ARCHITECT.
 CHECK ALL DIMENSIONS ON SITE.

- DRAWING TO BE READ IN CONJUNCTION WITH THE HEALTH AND SAFETY PLAN AND ALL RELEVANT RISK ASSESSMENTS.

N.B. Indicative Landscaping
Proposals provided by others.
For detailed landscaping and access
proposals refer to drawings by
Landscape Architect.

C 11/06/20 B 05/04/20 REV. DATE		ning Issue.	or Planning Issu	e. KB KB CHKD	
PROJECT	PROJECT				
	Private House at Town-O-Rule, near Bonchester Bridge				
CLIENT Mr J. R	CLIENT Mr J. Reddihough				
DRAWING	DDAWING				
Existing Ground & Site Plan					
SCALE 1:200	SHEET SIZE @ A1	DRAWN PJL	CHECKED KB	DATE 04/07/17	

SADLER BROWN **ARCHITECTURE**

JOB No		DRAWING No	REVISION	
21723		AL(0)101	С	
STATUS				
PLANNING				

